

Leon County Department of Development Support and Environmental Management

Street Naming Notification Information for Leon County And The City of Tallahassee, FL.

April – August 2021





Leon County Department of Development Support and Environmental Management



DATE: August 2021

TO: Distribution List

FROM: Lisa Scott, Leon County Addressing Program Coordinator

SUBJECT: Street Name Communications for Leon County and the City of

Tallahassee Florida from April – August 2021

The Department of Development Support and Environmental Management has approved this information packet for both Leon County and the City of Tallahassee. A location map of each street is included for reference.

Leon County New Street Name Notice

Project Mango Fulfillment Center:

A private commercial development. Located in Township 12, Section 18 1N, 1E.

- Levi Place a new privately maintained street with an address range of 2400-2750.
- Smile Lane a new privately maintained street with an address range of 6510-6520.
- Vineland Drive a publicly maintained street has been approved to extend north of Mahan Drive connecting with Thornton Road. The extended address range is: 2050-2700.
- Sahano Acres Effective September 9, 2021 this street name will be rescinded and no longer meet criteria for a named street. This action is required because two (2) homes on this named street will be removed within this project boundary. The one (1) remaining home will be addressed to Thornton Road.



The City of Tallahassee Street Name Change Notifications

For additional information contact the City of Tallahassee Growth Management Department at (850) 891-7100 or by email at Addressing@talgov.com

Located in Railroad Square (a.k.a. Downtown Industrial Park) - In Township 41, Section 01, 1S 1W. The following streets within this commercial plaza are approved for renaming with an effective date of change August 27, 2021. Special note: The suffix of square should be abbreviated as SQ for data tracking purposes but, was approved by the ASC to be spelled out on the street sign.

- McDonnell Drive has been renamed to Railroad Sq.
- Commercial Drive has been renamed to Railroad Sq.
- Industrial Drive has been renamed to Railroad Sq.

Located in Villa Mitchell Subdivision and extending through Florida A & M University Campus – In Township 41, Section 01, 1S 1W.

Gamble Street east off FAMU Way has been renamed to - Robert and Trudie Perkins Way.

Special Notes:


- The August 27, 2021 date established for this street name change has been adjusted to meet the street sign placement request of September 10, 2021.
- The segment of Gamble Street east off FAMU Way has been rescinded and will no longer be tracked as an official street name.



New Street Nationfication Map for Leon County FL

Leon County Addressing Unit
Department of Development Support and Environmental Management







Project Mango Fulfillment Center in Township 12 Section 18, 1N 2E

- 1. Levi Place address range is 2400- 2750 for this private street.
- 2. Smile Lane address range is 6510-6520 for this private street.
- 3. Vineland Drive a public street has been approved to extend north of Mahan Drive connecting with Thornton Road. The increased range is 2050 2700.
- 4. Sahano Acres Effective September 9, 2021 this street name will be rescinded and will no longer exist. All remaining addresses associated with this private street will be addressed from Thornton Road.

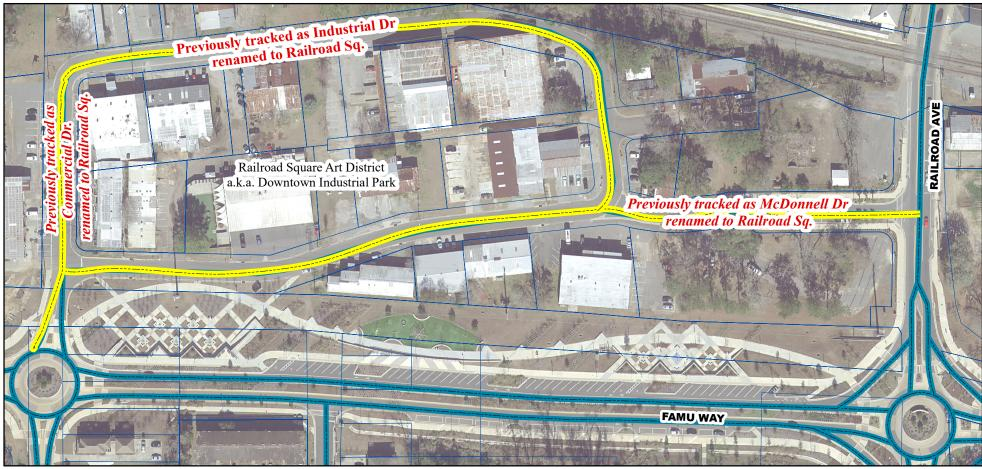






Leon County and The City of Tallahassee Street Renaming Notification Map

Department of Development Support and Environmental Management Leon County Addressing Unit





80 Feet

Located in Railroad Square Art District (a.k.a. Downtown Industrial Park) In Township and Section 41-01, 1S 1W

The following streets have been renamed:
MCDONNELL DRIVE has been renamed to RAILROAD SQ.
COMMERCIAL DRIVE has been renamed to RAILROAD SQ.
INDUSTRIAL DRIVE has been renamed to RAILROAD SQ.

The effective date of change is AUGUST 27, 2021

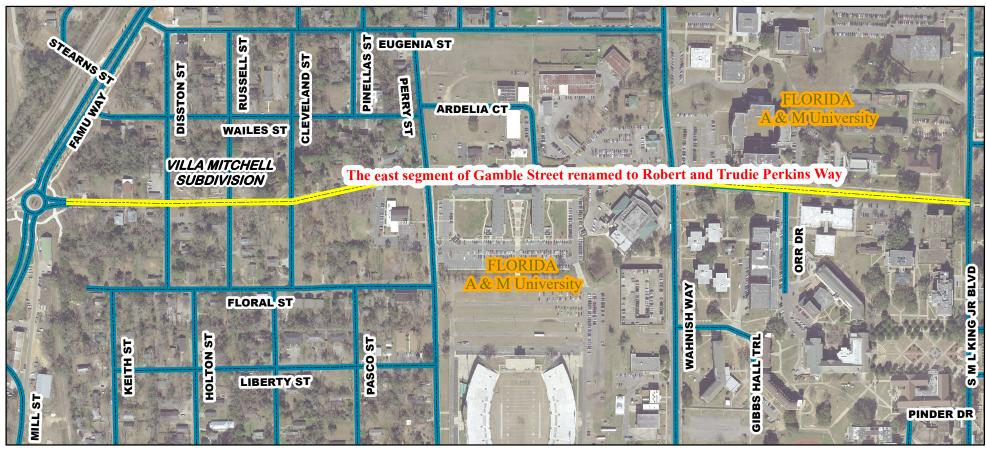
Special Note: The suffix of Square should be abbreviated as SQ for tracking purposes but was approved by the ASC to be spelled out on the erected street sign.





Leon County and The City of Tallahassee Renaming Notification Map

Department of Development Support and Environmental Management Leon County Addressing Unit



In Township 41 and Section 01, 1S 1W Extending through the Villa Mitchell Subdivision and Florida A & M University Campus



connecting with South M L King Boulevard has been renamed to:

The segment of Gamble Street branching east off FAMU Way and

Robert and Trudie Perkins Way

Special Notes:

The August 27, 2021 date established for this street name change has been adjusted to meet the street sign placement request of September 10, 2021.

The segment of Gamble Street branching west off FAMU Way has been abandon and will no longer be tracked as a named street.



